

## State of New Jersey Department of Environmental Protection Geological Survey

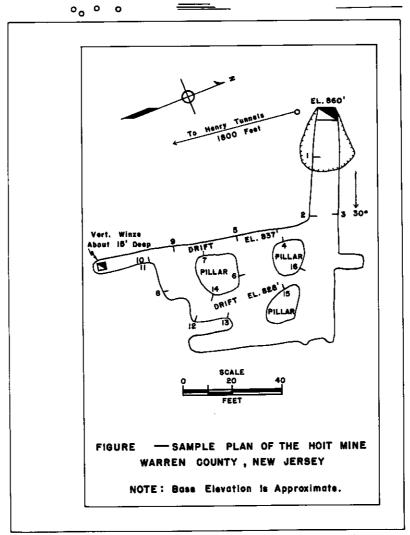


#### **Information Disclaimer**

The State of New Jersey makes great effort to provide secure, accurate and complete information. However, portions of the information contained here may be incorrect or not current.

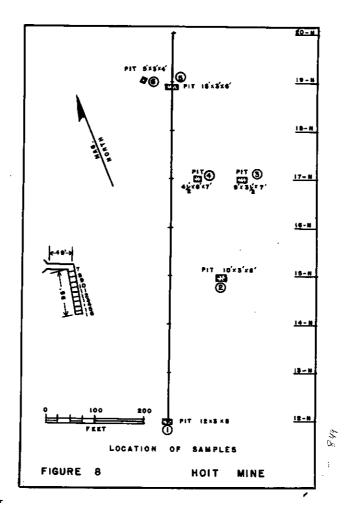
The State of New Jersey, its officers, employees or agents shall not be liable for damages or losses of any kind arising out of or in connection with the use or performance of information, including but not limited to, damages or losses caused by reliance upon the accuracy or timeliness of any such information, or damages incurred from the viewing, distributing, or copying of those materials.

The materials and information provided here are provided "as is." No warranty of any kind, implied, expressed, or statutory, including but not limited to the warranties of non-infringement of third party rights, title, merchantability, fitness for a particular purpose, and freedom from computer virus, is given with respect to the contents of this document.



1-2015

30002 391 14.5:1 300820

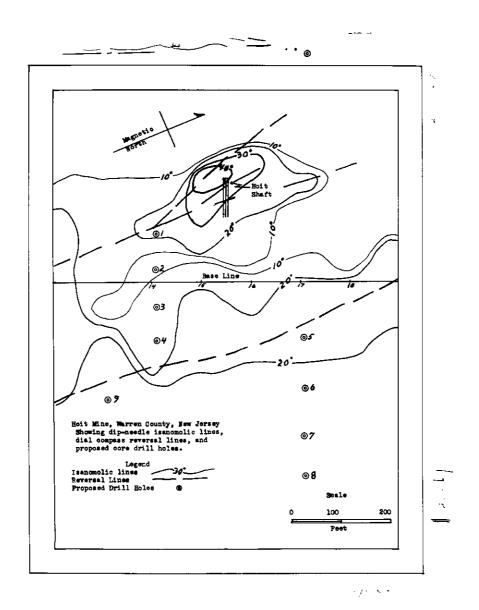


A 241 A

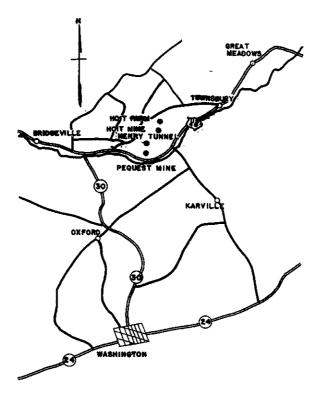
# 30002[420[14.5:1]300849

West Vertical Section at Sta. 14 M. Ore Eheots and Proposed Drill Holes Dotted Holes and Ore Shoot are 500 Feet Farther North South North Longitudinal Section Parallel to Sase Line Shows Probable Pitch of Ore Shoots BOIT MINE, WARREN COUNTY, NEW JERSEY Scale 100 200

30002 394 14.5:1 300823



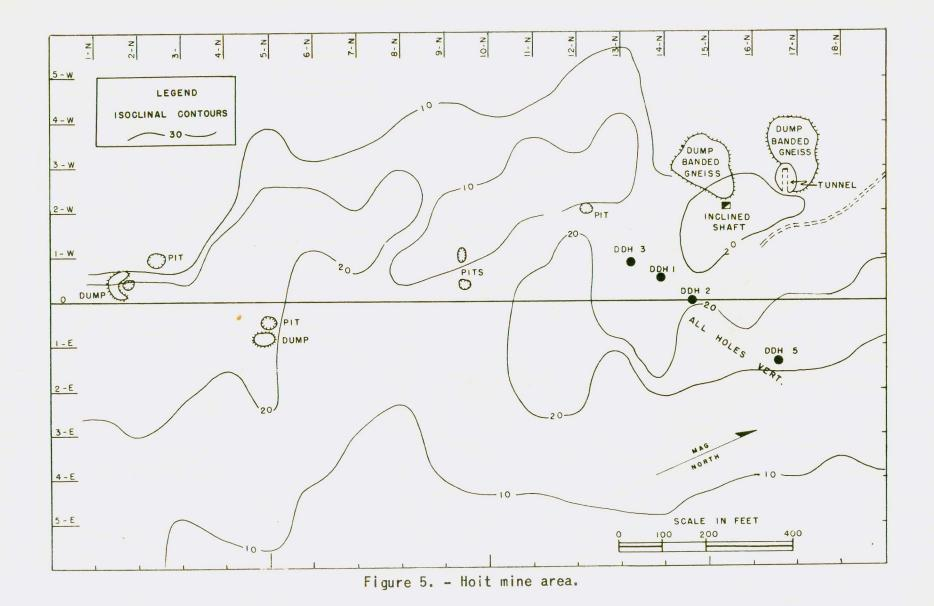
30002 393 14.51 3008 22



U. S. DEPARTMENT OF THE INTERIOR
SUREAU OF MINES
LOCATION OF HOIT FARM,
HOIT MINE, HEMRY TUMMEL, PEQUEST MINE
WARNEN COUNTY, NEW JERSEY
SCALE
MILES
MILES
MILES
MILES

A = 41

30002 390 14.5.1 300819



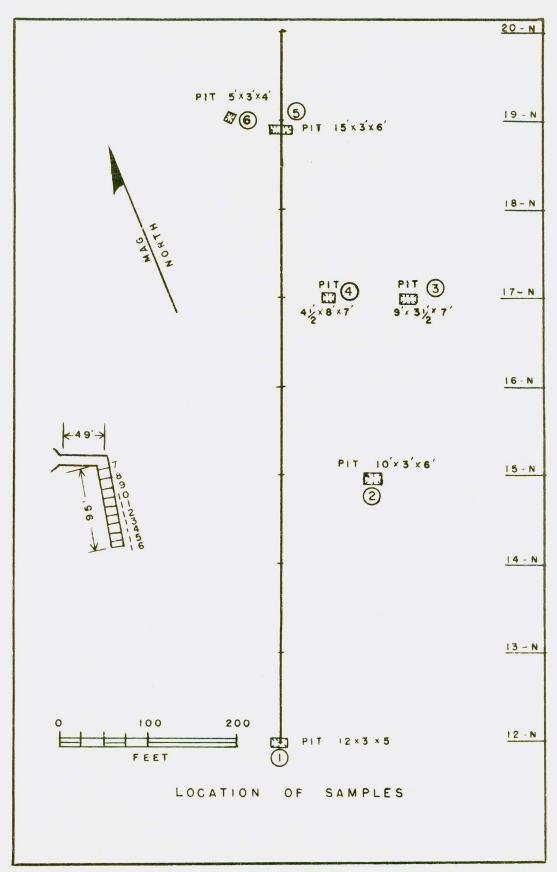
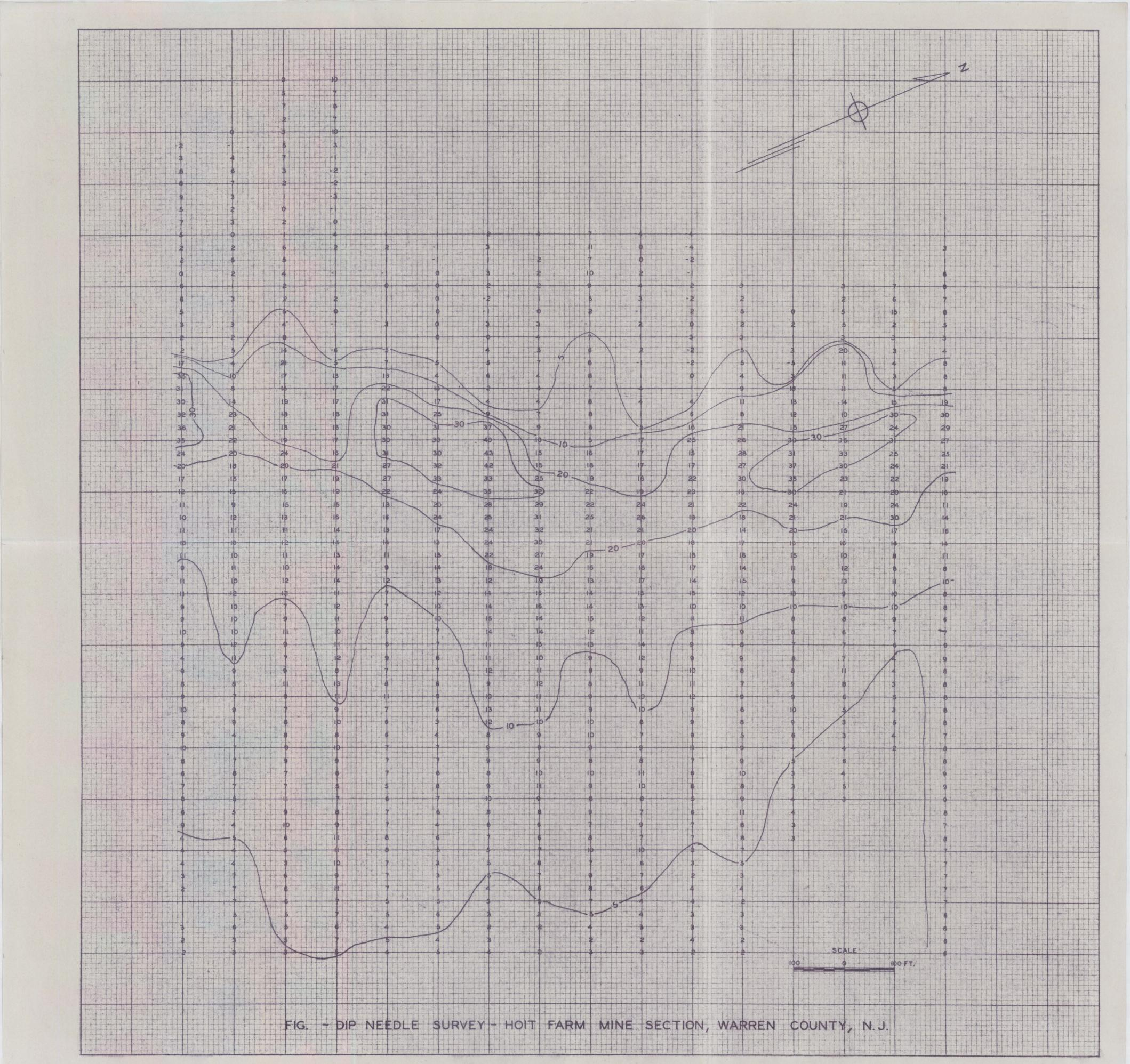
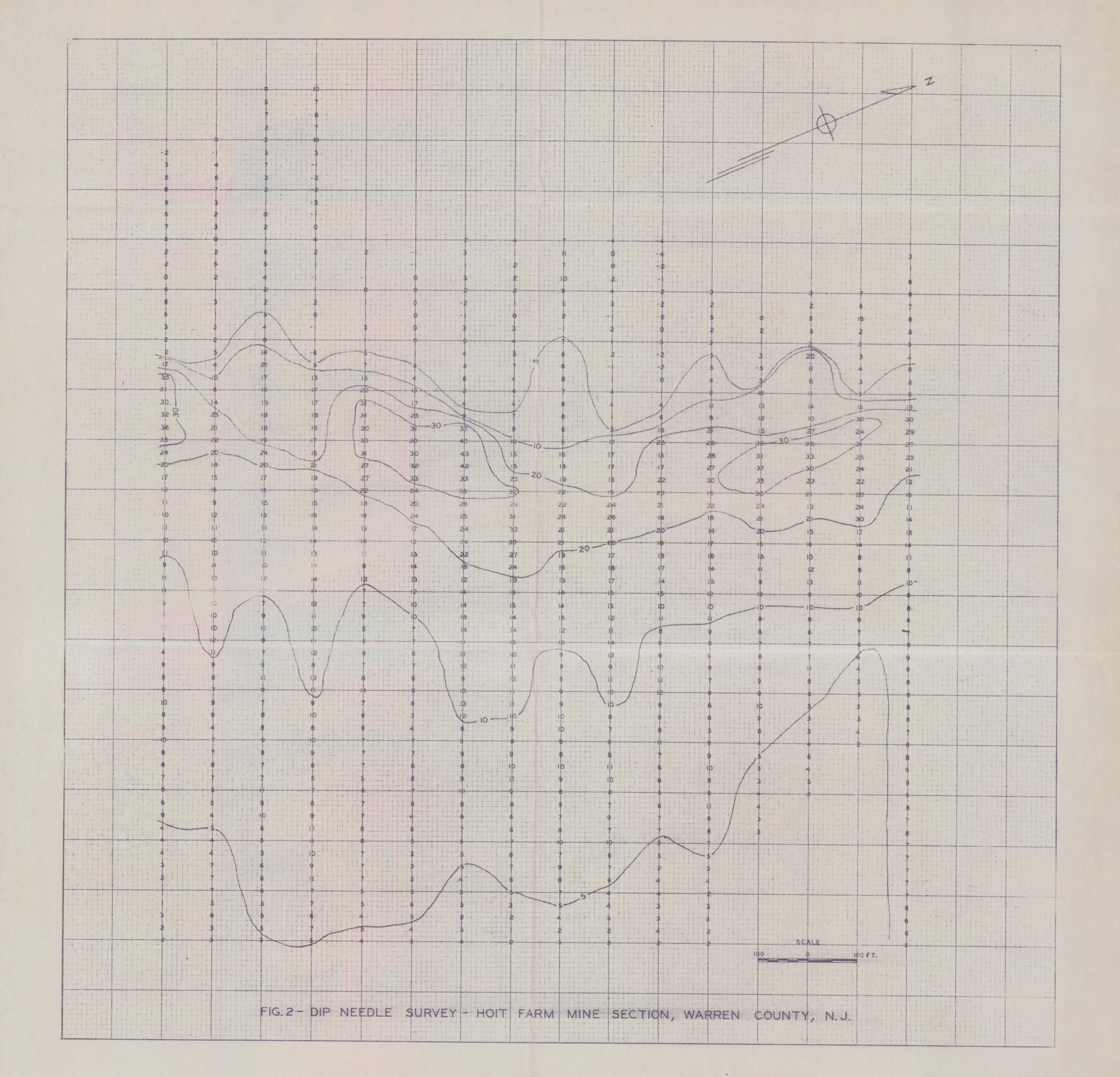
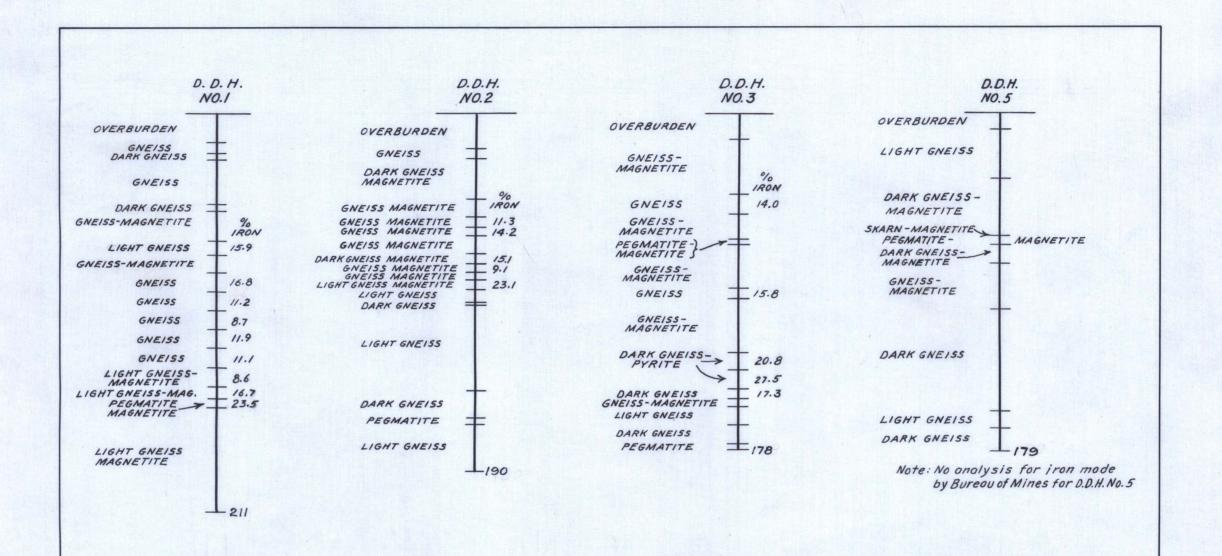


Figure 8. - Hoit mine.

700 800 SCALE 900 1000 FIG. 2 - RECONNAISSANCE DIP NEEDLE SURVEY MAP IN VICINITY OF HOLT MINE GEORGEE WILLIAMS, OWNER, GREAT MEADOWS, NEW JERSEY







### LEGEND

OVER BURDEN
LIGHT GNEISS & GNEISS
DARK GNEISS
PEGMATITE

### HOIT MINE

DRILLING DONE BY BUREAU OF MINES 1945 ALL HOLES VERTICAL

VERTICAL SCALE

7181